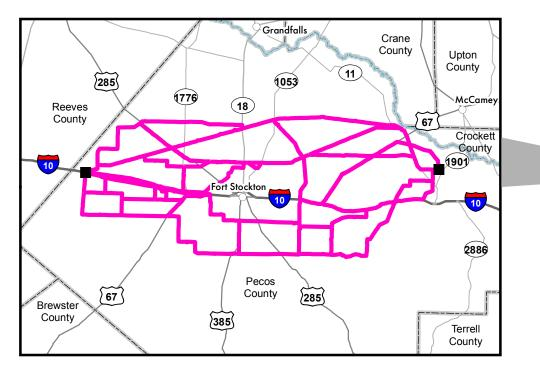
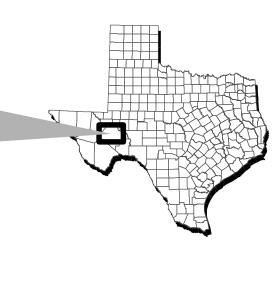
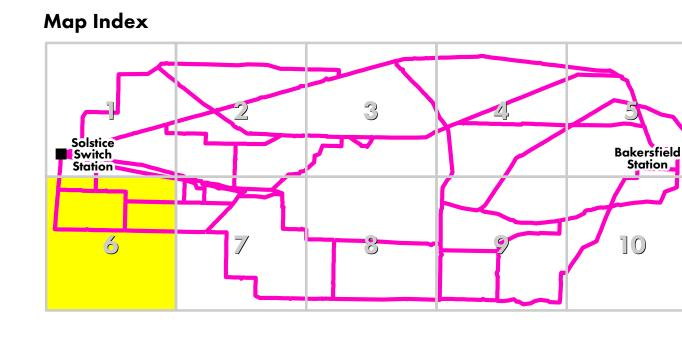





The Lower Colorado River Authority and its employees are committed to enhancing the lives of Texans through water stewardship, energy and community services. LCRA was created by the Texas Legislature in 1934. The organization neither levies taxes nor receives tax money. This map has been produced by the Lower Colorado River Authority for its own use. Accordingly, certain information, features or details may have been emphasized over others or may have been left out. LCRA does not warrant the accuracy of this map, either as to scale, accuracy or completeness. Aerial Imagery: February 24-26, 2018 Parcel Data: 10/2018







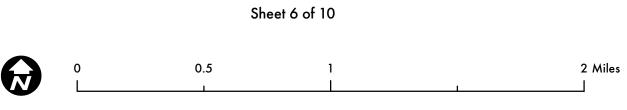


County Boundary

**Existing Substation** Existing 69-kV Transmission Lines Existing 138-kV Transmission Lines

Existing 345-kV Transmission Lines Railroads

**345-kV Transmission Line Project** Location of Directly Affected Parcels and Habitable Structures



Habitable Structure 1 inch = 2,000 feet