Basin Conditions Update

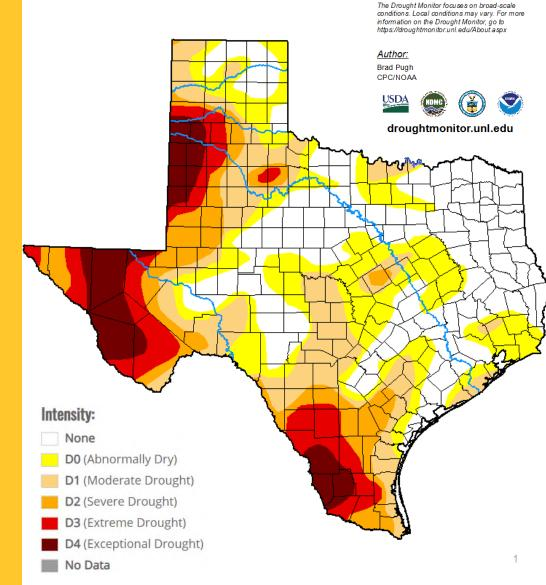
Water Operations Committee Meeting May 19, 2021





U.S. Drought Monitor

Texas



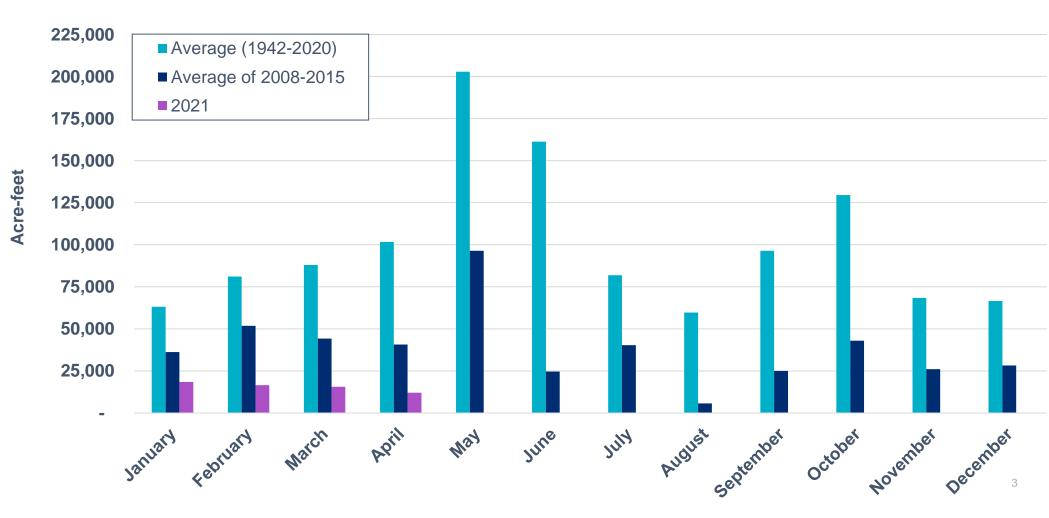
As of May 4, 2021

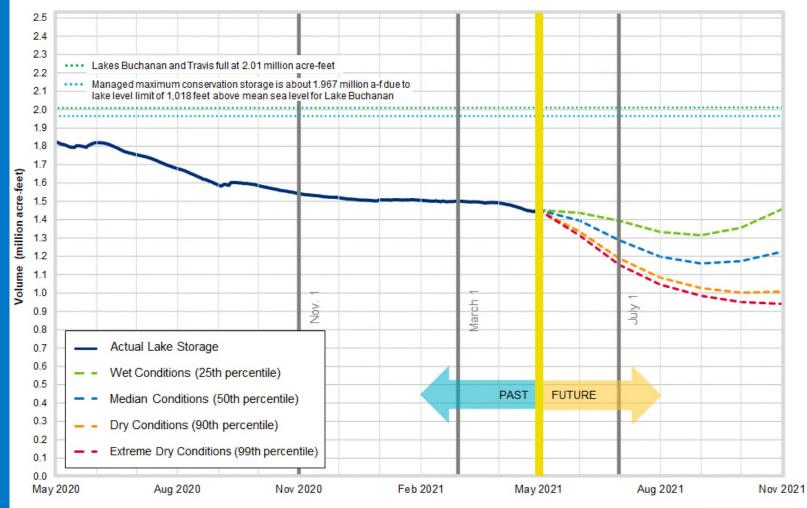
U.S. Drought Monitor

Lower Colorado **River Basin**

Mullin Llano Junction Austin Columbus Bay Intensity D0 Abnormally Dry D1 Drought - Moderate D2 Drought - Severe D3 Drought - Extreme As of May 4, 2021 D4 Drought - Exceptional 2

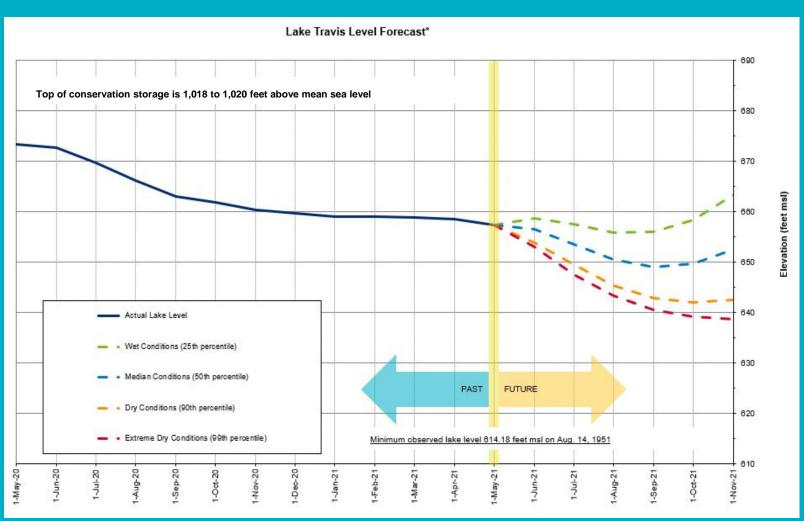
Water Flowing Into the Highland Lakes





Lakes Buchanan and Travis Total Combined Storage Projections

Date: May 1, 2021 Note: One acre-foot equals 325,851 gallons

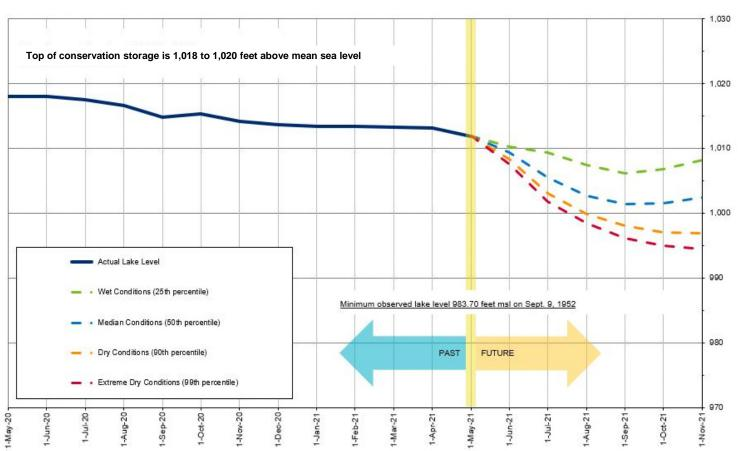


Average for May: 669.87 feet msl

Historic low (1951): 614.18 feet msl

*Based on results from the draft stochastic model under development to reflect provisions of the 2020 Water Management Plan

5



Lake Buchanan Level Forecast*

Average for May: 1,012.89 feet msl

Elevation (feet msl)

Historic low (1952): 983.70 feet msl

*Based on results from the draft stochastic model under development to reflect provisions of the 2020 Water Management Plan

6

Lake Level Comparisons

	May 1, 2020	May 1, 2021
Lake Travis (feet msl)	673.30	657.37
Lake Buchanan (feet msl)	1,017.96	1,011.91
Combined storage* (a-f)	1,823,565	1,454,942

*For purposes of the 2020 Water Management Plan, the combined storage is defined as the total of the daily average volume of water in lakes Buchanan and Travis. This determination excludes any water in Lake Buchanan above elevation 1,018 feet msl in the months of May through October or above 1,020 feet msl in the months of November through April and any water in Lake Travis above elevation 681 feet msl.