Basin Conditions
Update

Water Operations Committee Meeting

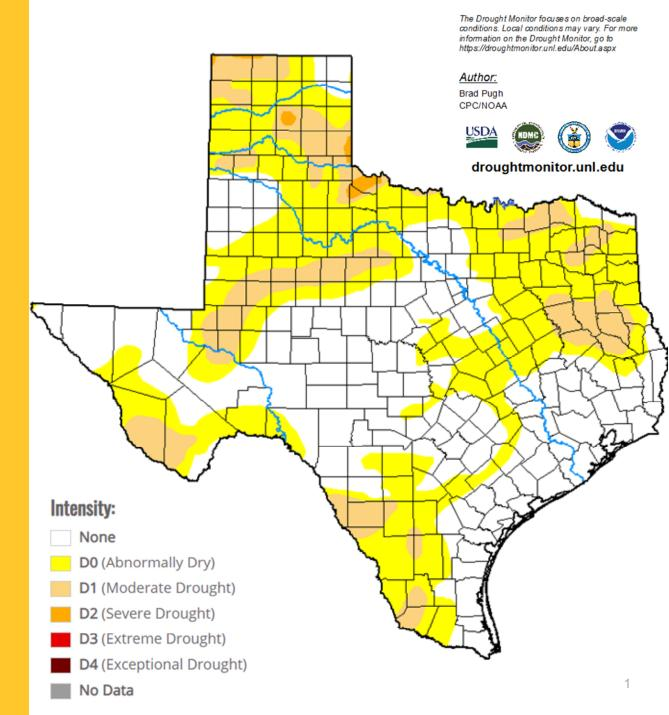
Oct. 19, 2021





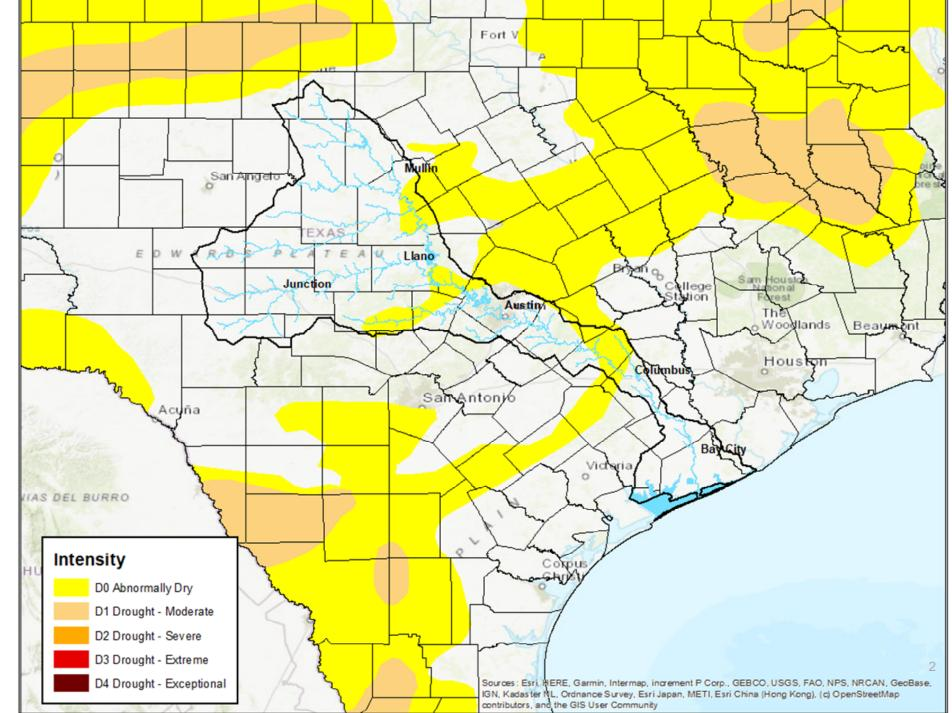
U.S. Drought Monitor

Texas



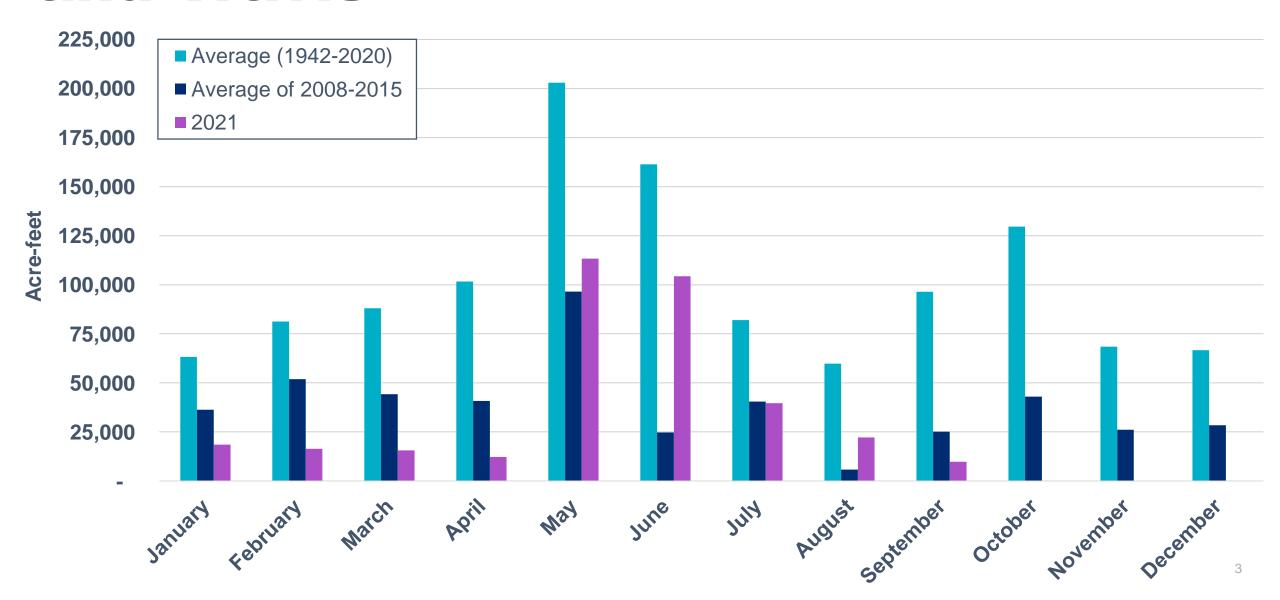
U.S. Drought Monitor

Lower Colorado River Basin

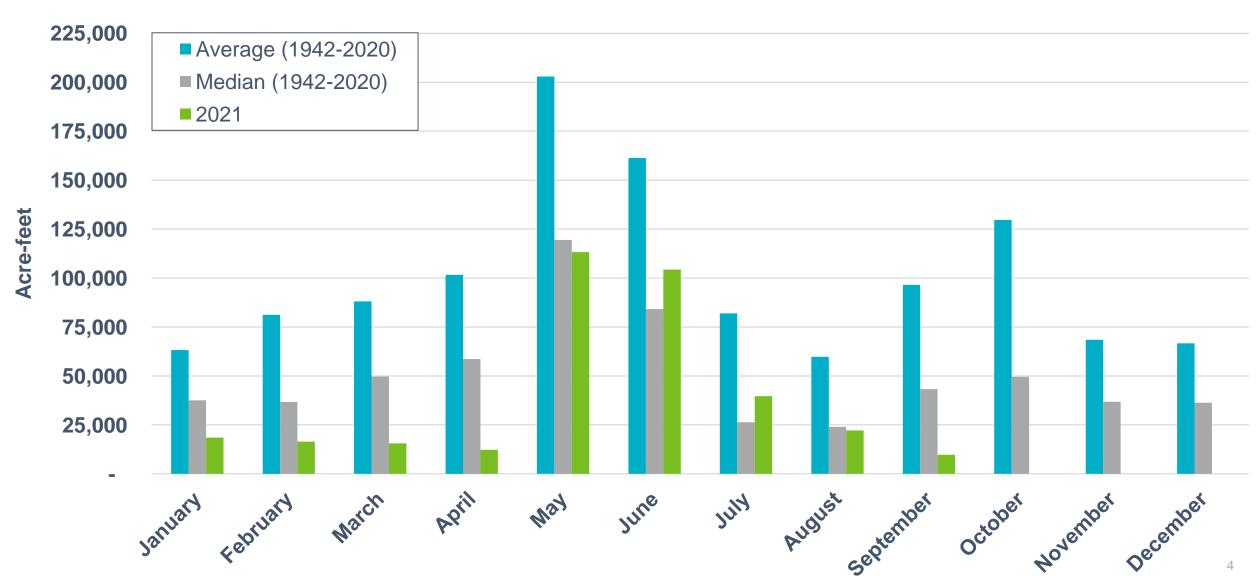


As of Oct. 12, 2021

Water Flowing Into Lakes Buchanan and Travis



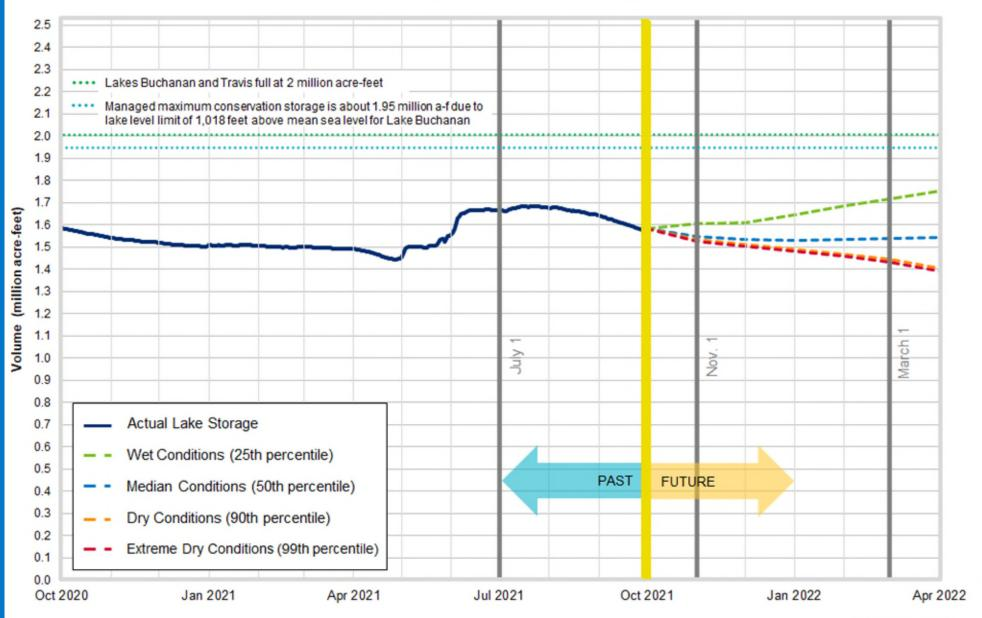
Water Flowing Into Lakes Buchanan and Travis – Median

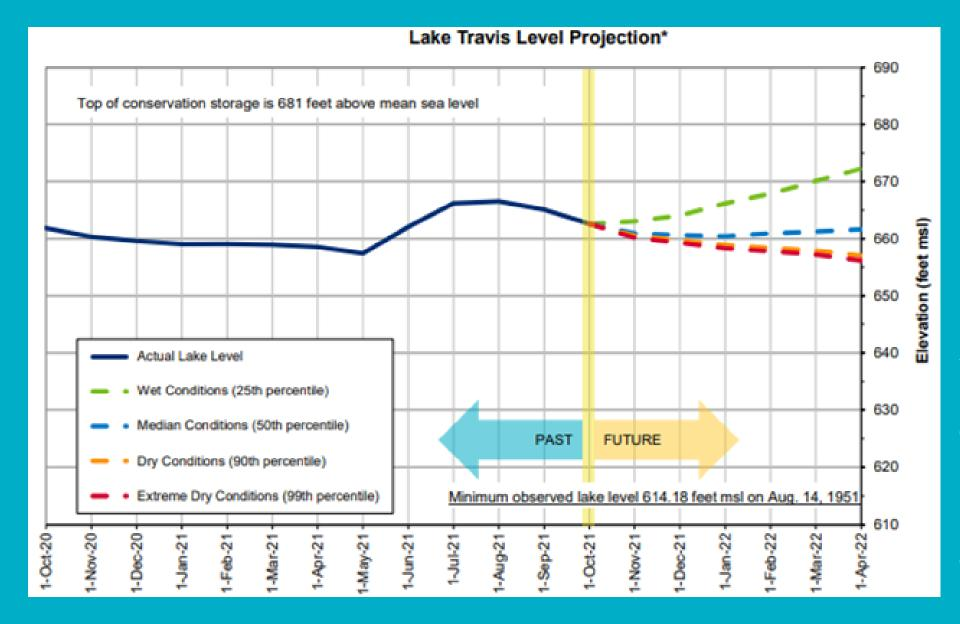


Agricultural Operations Update Second Season Summary Calendar Year 2021 (as of Oct. 8, 2021)

	Rice	Turf	Row Crop	Pasture	Wildlife
Gulf Coast Agricultural Division					
Contracts	11	6	0	0	9
Acres contracted	4,358.56	1,715.11	0	0	2,229.30
Water delivered (a-f)	3,998.80	160.25			918.39
Lakeside Agricultural Division					
Contracts	43	0	0	0	17
Acres contracted	15,666.41	0	0	0	1,299.00
Water delivered (a-f)	15,369.55				1,285.37
Garwood Agricultural Division					
Contracts	47	0	0	0	31
Acres contracted	17,308.14	0	0	0	4,090.25
Water delivered (a-f)	18,535.41				2,847.94

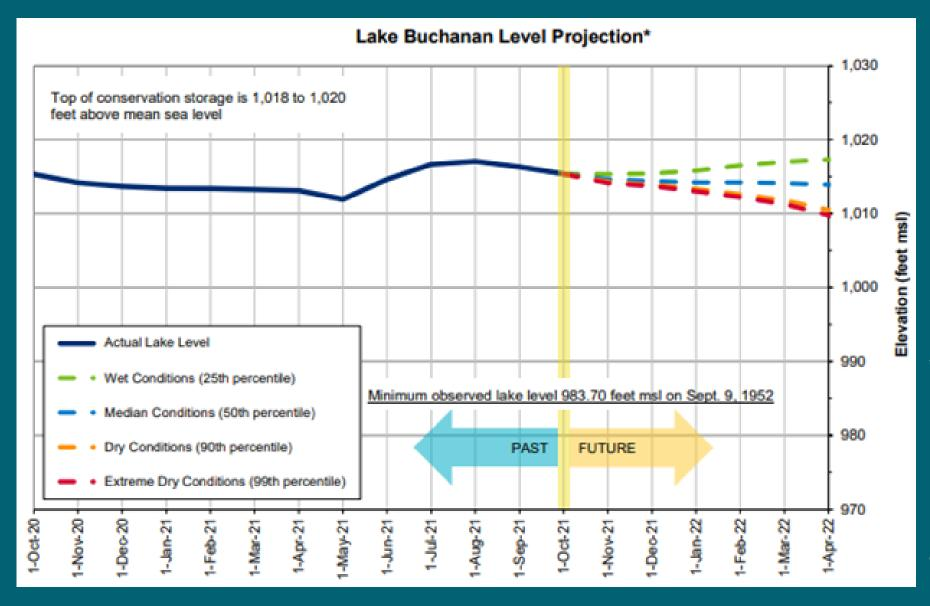
Lakes Buchanan and Travis Total Combined Storage Projections





Average for October: 664.66 feet msl

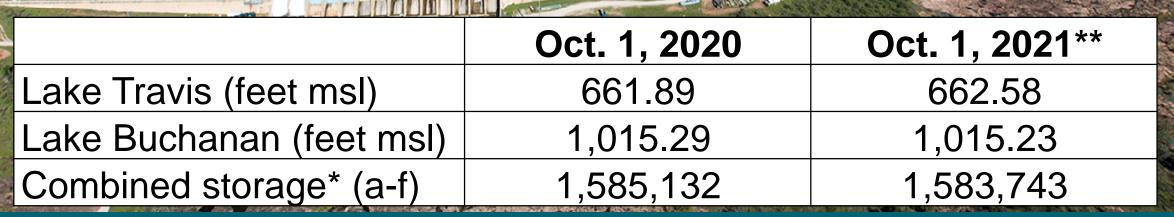
Historic low (1951): 614.18 feet msl



Average for October: 1,010.45 feet msl

Historic low (1952): 983.70 feet msl





^{*}For purposes of the 2020 Water Management Plan, the combined storage is defined as the total of the daily average volume of water in lakes Buchanan and Travis. This determination excludes any water in Lake Buchanan above elevation 1,018 feet msl in the months of May through October or above 1,020 feet msl in the months of November through April and any water in Lake Travis above elevation 681 feet msl.

^{**} Effective May 27, 2021, storage volumes for lakes Buchanan and Travis are based on the Texas Water Development Board volumetric surveys published in 2020 (Buchanan) and 2021 (Travis).

